Regional Desalination Project

June 2011-Monthly Progress Report







Prepared By: Regional Desalination Project Manager

Table of Contents

SECTION 1	PROJECT BACKGROUND	3
INTRODUCT	ION	3
	ND NEED	
SECTION 2	DESCRIPTION OF REGIONAL DESALINATION PROJECT	6
SECTION 3	PROJECT COST ESTIMATE AND SCHEDULE	8
Cost Estim	IATE	8
SCHEDULE		9
Schedule	Status	9
SECTION 4	PROJECT BUDGET	10
Budget S	tatus	10
SECTION 5	PROJECT STATUS UPDATES	14
TASK 1: OV	/ERALL PROJECT MANAGEMENT	14
TASK 2: FU	NDING	14
TASK 3: EN	VIRONMENTAL COORDINATION	14
TASK 4: PE	RMITTING	14
TASK 5: SY	STEM-WIDE ENGINEERING	15
TASK 6: BR	ACKISH SOURCE WATER WELLS	15
	Brackish Source Water Pipeline	
TASK 9: DE	SALINATION PLANT	16
TASK 10: M	ICWD Product Water Pipeline	16
TASK 11: C	AW COORDINATION	16
	1CWD Tie-in Pipeline	
TASK 13: C	ONSTRUCTION MANAGEMENT	16
LIST OF ACI	RONYMS AND ABBREVIATIONS	17

Section 1 Project Background

Introduction

The Regional Desalination Project (RDP), located in the Monterey Bay area of California, will replace existing Monterey Peninsula water supplies that are constrained by recent legal decisions and will provide a new water supply for redevelopment of the former Fort Ord. The RDP is being implemented through a Water Purchase Agreement, a 3-way partnership of the Marina Coast Water District (MCWD), the Monterey County Water Resources Agency (MCWRA), and the California-America Water Company (CAW). The overall purpose of each agency is:

- MCWD provides water service to the City of Marina and the former Fort Ord. MCWD
 acts on behalf of persons served to furnish water for beneficial use, to protect the
 groundwater underlying MCWD, and to conserve the water supply for future as well as
 present use.
- MCWRA's boundaries are coexistent with Monterey County's boundaries and MCWRA
 is responsible under the Agency Act to control groundwater extractions to prevent the
 loss of usable groundwater through intrusion of seawater, to replace groundwater through
 the development and distribution of a substitute surface supply, and to prohibit
 groundwater exportation from the Salinas Basin.
- CAW provides water service in various areas within California, including a service area in Monterey County, adjacent to MCWD Service Area and within the boundaries of MCWRA.

MCWD, MCWRA and CAW, individually and collectively, have determined that the Regional Desalination Project is the least costly of any proposed alternative projects, is the most feasible of those projects, and is in the best interests of the customers served by each of MCWD and CAW. The Parties have also determined that the Regional Desalination Project best conserves and protects public trust assets and resources.

The Regional Desalination Project will replace existing water supplies that are constrained by recent legal decisions affecting the Carmel River and Seaside Groundwater Basin water resources. Specifically, the State Water Resources Control Board (SWRCB) Order No. WR 95-10 (Order 95-10) and the Monterey County Superior Court adjudication of water rights in the Seaside Groundwater Basin reduce California American Water's (CAW's) use of its two primary sources of supply for the Monterey District and provide an immediate impetus for the Regional Desalination Project. In addition, the Regional Desalination Project will assist Marina Coast Water District (MCWD) in meeting their long-term obligations to supply potable water for approved redevelopment of the former Fort Ord area.

The Regional Desalination Project will extract a combination of seawater and brackish water, produce potable water, convey it to the existing MCWD and CAW distribution systems, and increase the system's use of storage capacity in the Seaside Groundwater Basin. The Regional Desalination Project will consist of several distinct components: Brackish Source Water Wells

and Brackish Source Water Pipeline; a Desalination Plant; brine disposal Outfall Facilities; Product Water Pipelines, storage facilities, and an aquifer storage and recovery (ASR) system.

Purpose and Need

The purpose of the Regional Desalination Project is to provide a replacement water supply for the Monterey Peninsula (defined as CAW's Monterey District Service Area) and a sustainable supply for approved redevelopment of the former Fort Ord area within MCWD's Ord Community Service Area that will:

- Reduce existing diversions from the Carmel River natural watercourse and withdrawals from the Seaside Groundwater Basin/aquifers;
- Reclaim seawater-intruded (brackish) water in the 180-Foot Aquifer of the Pressure Zone of the Salinas Valley Groundwater Basin, an impaired aquifer
- Improve and maintain the hydrologic balance of the Salinas Groundwater Basin;
- Protect listed species in the riparian and aquatic habitat below San Clemente Dam;
- Protect the local economy from the effects of an uncertain water supply
- Minimize water rate increases by creating a more sustainable and diversified water supply portfolio
- Implement a conjunctive-use project consistent with regional integrated resource management principles that will improve the Carmel River watershed and multiple groundwater basins; and
- Implement a project that promotes and applies a watershed perspective through a regional planning effort and collaborative partnership amongst the entities.

The primary objectives of the local agencies and CAW in developing the Regional Desalination Project are to:

- Satisfy CAW's obligations to meet the requirements of SWRCB Order 95-10;
- Diversify and create a reliable drought-proof potable water supply of 10,500 AFY;
- Protect the Seaside Basin for long-term reliability;
- Protect listed species in the riparian and aquatic habitat below San Clemente Dam;
- Protect the local economy from the effects of an uncertain water supply;
- Minimize water rate increases by creating a diversified water supply portfolio;
- Satisfy MCWD's obligations to provide a water supply adequate to meet the demand associated with approved redevelopment of the former Fort Ord;

- Satisfy Monterey County Water Resources Agency's (MCWRA's) obligation to maintain hydrologic balance of the Salinas Groundwater Basin;
- Satisfy MCWRA's obligation to protect agricultural water users' utilization of water resources;
- Maximize funding opportunities through regional cooperation; and
- Integrate urban, agricultural and environmental objectives.

Section 2 Description of Regional Desalination Project

Per the Water Purchase Agreement, the Project includes two general categories of facilities characterized by public versus private ownership:

- The **Project Facilities** will be owned and operated by the public agencies (MCWD, MCWRA, and MRWPCA)
- The **CAW Facilities** will be owned and operated by CAW.

Collectively, these constitute the Regional Desalination Project and include Brackish Source Water Wells, Brackish Source Water Pipeline, Desalination Plant; brine discharge Outfall Facilities; Product Water Pipelines and storage facilities; and an aquifer storage and recovery system (ASR). The overall RDP components are illustrated on Figure 1 and summarized in Table 1. The Project Facilities, which will be funded by the Private Activity Bonds, are described in more detail following Table 1.

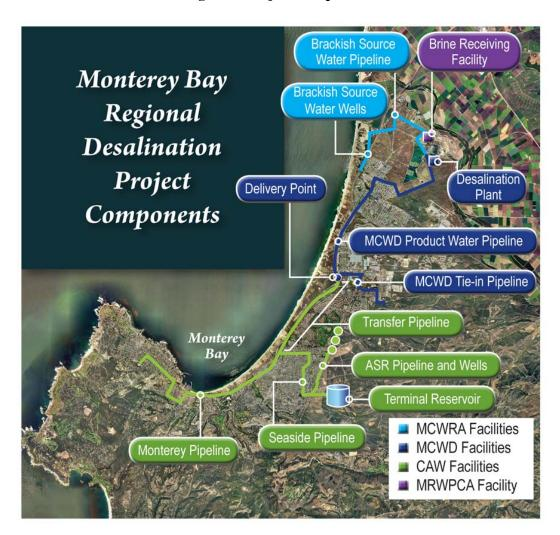


Figure 1: Project Components

Table 1. Overview of the Regional Desalination Project Components

Project Component	Description	Ownership			
		-			
Project Facilities Brackish Source Water Wells	Between one and five vertical wells drilled in the 180-Foot Aquifer and between one and five slanted seawater intake wells, for a total of six source water wells. Vertical wells will be located west of Highway 1 between the coastal dunes and Highway 1. Source water will be approximately 85% seawater and 15% seawater-intruded groundwater. Final well configuration to be determined based on Test Well Program.	MCWRA			
Brackish Source Water Pipeline	25,000 linear feet (LF) of 36 to 42-inch pipe conveying the source water from the wells to the Desalination Plant.	MCWRA			
Desalination Plant	Reverse osmosis treatment plant with a peak production rate of 10 million gallons per day (mgd). On-site facilities include treatment processes, clearwells, brine storage tank, distribution pump station, brackish water meter, product water meter, and non-process structures.	MCWD			
MCWD Outfall Facilities and MRWPCA Outfall Facilities	A pipeline for brine conveyance from the Desalination Plant to the outfall headworks (2,500 LF of 36-inch diameter pipeline) and modifications to the existing MRWPCA outfall pipeline, including a new Brine Receiving Facility for monitoring, metering, mixing, and sampling the brine and combined effluent.	MCWD (pipeline) MRWPCA (Brine Receiving Facility)			
MCWD Product Water Pipeline	A pipeline for conveyance of product water from the Desalination Plant to Delivery Point (31,000 LF; 36-inch)	MCWD			
MCWD Tie In Pipeline	A pipeline for conveyance of product water from the Delivery Point to MCWD Reservoir B and/or C (12,500 LF; 24-inch)	MCWD			
CAW Facilities		<u>I</u>			
Transfer Pipeline	A pipeline for conveyance of product water from the Delivery Point to the western terminus of Auto Center Parkway near Del Monte (15,000 LF; 36-inch)	CAW			
Seaside Pipeline	A pipeline for conveyance of product water from the Western terminus of Auto Center Parkway to the Terminal Reservoir (13,000 LF; 36-inch)	CAW			
Monterey Pipeline	A pipeline for conveyance of product water from the Western terminus of Auto Center Parkway to Eardley Pump Station, including Presidio of Monterey portion (28,700 LF; 36-inch)	CAW			
Terminal Reservoirs and Associated Facilities	Two, 3-MG reservoirs, 130 feet in diameter, and overflow - retention/infiltration basin.	CAW			
ASR System	CAW				
Valley Greens Pump Station	3-mgd capacity, four 25-hp pumps on 800 square foot area.	CAW			
Note: Pipeline lengths are a	pproximate.				

Section 3 Project Cost Estimate and Schedule

Cost Estimate

The Water Purchase Agreement establishes a project Cost Cap for the Regional Desalination Project. The summary of the Cost Cap and the CAW facilities can be seen in Table 2 below. Project costs will be monitored for compliance within the established Cost Cap. There have been no changes in the Project Cost Estimate during this reporting period.

Table 2. Project Cost Estimate

Facility	Total Estimated Cost	% Total
Brackish Source Water Wells and Pipeline	\$ 39,800,000	10%
Desalination Plant	\$134,800,000	33%
MCWD Product Water Pipeline	\$ 28,000,000	7%
Construction Costs Total	\$202,600,000	
Pre-Effective Date Costs (1)	\$ 14,000,000	3%
Post-Effective Date Implementation Costs (2)	\$ 59,000,000	15%
Right of Ways, Easements, Outfall	\$ 6,900,000	2%
Reserve Fund/Cost of Obtaining Financing	<u>\$ 15,000,000</u>	4%
MCWRA/ MCWD Total	\$297,500,000	
CAW Facilities (CAW Only) (3)	<u>\$107,000,000</u>	26%
Project Total	\$404,500,000	

Notes:

- (1): Project costs incurred by MCWD and MCWRA prior to January 11, 2011.
- (2): Cost includes: design, permitting, project management, construction management, and legal fees
- (3): CAW Facility costs are not included in the forecasted costs in Figure 5 and Figure 6

Schedule

The Regional Desalination Project implementation schedule is presented in Figure 2. There have been no updates to this schedule during this reporting period. See following page.

2011 2012 2013 2014 2015 Q2 Q3 Q2 Q3 Q2 Q3 Q4 Task Q1 | Q2 | Q3 | Q4 | Q1 | Q2 Q3 Q4 Q1 Test Wells **Brackish Source Water Wells** Brackish Source Water Pipeline **Desalination Plant** MCWD Product Water Pipeline **CAW Facilities**

Figure 2. Summary Schedule

Schedule Status

The overall project schedule is being impacted due to the stoppage of work on the Brackish Source Water Wells and Brackish Source Water Pipeline. Information from these facilities is needed for the final submittals of the Test Well and overall project Coastal Development Permit applications. Delays in obtaining the permits will impact initiation of construction of the project facilities. The full impacts to the project schedule are not known at this time. Once the impacts are better defined the project schedule will be updated and the results will be incorporated into the schedule presented in Figure 2.

Construction Schedule: No construction activities have occurred to date, the construction schedules in Figure 2 are estimated timelines. When construction activities begin the contractors will be required to provide detailed schedules so progress can be tracked and updated in the master project schedule.

Section 4 Project Budget

For the month of June 2011, the Project Management Team spent \$636,147. To date, the Project Management Team has spent \$2,939,352, which is 11.3% of the total PMA budget. A breakdown of the monthly and total expenditures by facility owner can be seen in Table 3 and Table 4 below and the details of the monthly invoice allocation can be seen in Appendix A. Monthly and cumulative forecast vs. actual costs for the PMA and the entire Regional Desalination Project can be seen in Figure 3 thru Figure 6 below.

Table 3. Monthly Expense by Facility Owner

Task	Invoice	MCWD	MCWRA	CAW
Task 1 Program Management	\$ 90,140.13	\$ 59,186.26	\$ 23,733.57	\$ 7,220.30
Task 2 Funding	\$ 14,003.75	\$ 11,155.65	\$ 2,711.60	\$ 136.50
Task 3 Environmental Coordination	\$ 20,084.41	\$ 7,790.17	\$ 7,287.48	\$ 5,006.76
Task 4 Permitting	\$ 64,357.04	\$ 35,039.44	\$ 18,872.40	\$ 10,445.20
Task 5 System-wide Engineering	\$ 13,277.46	\$ 7,853.07	\$ 856.52	\$ 4,567.87
Task 6 Brackish Wells	\$ 7,642.01	\$ -	\$ 7,642.01	\$ -
Task 7 & 8 Brackish Water Pipeline	\$ -	\$ -	\$ -	\$ -
Task 9 Desalination Plant	\$ 422,093.88	\$ 422,093.88	\$ -	\$ -
Task 10 Product Water Pipeline	\$ 4,038.75	\$ 4,038.75	\$ -	\$ -
Task 11 CAW Coordination	\$ -	\$ -	\$ -	\$ -
Task 12 MCWD Tie-in Pipeline	\$ 510.00	\$ 510.00	\$ -	\$ -
Task 13 Construction Management	\$ -	\$ -	\$ -	\$ -
Total	\$ 636,147.43	\$ 547,667.22	\$ 61,103.59	\$ 27,376.62
% of Invoice		86%	10%	4%

Table 4. PMA Budget Status Summary

	Billed to Date		MCWD	MCWRA	CAW		
Budget	\$	26,050,000	\$ 20,596,000	\$ 4,163,000	\$	1,293,000	
Billed to Date	\$	2,939,352	\$ 2,100,628	\$ 634,309	\$	204,415	
Remaining	\$	23,110,648	\$ 18,495,372	\$ 3,528,691	\$	1,088,585	
% Remaining		88.7%	89.8%	84.8%		84.2%	

Budget Status

PMA Contract: As seen in Figure 3 below, the PMA expenditures for the month of June are lower than the planned expenditures. The reduction of monthly expenditures is primarily due to MCWRA's direction to not work on the Brackish Source Water Wells and Brackish Source Water Pipeline. This stoppage of work is impacting the project schedule (see schedule status below).

Regional Desalination Project: The actual project expenditures are running slightly lower than forecasted.

Construction Costs: No construction activities have occurred to date, construction costs in Table 2 are estimated values. When construction activities begin, the bid costs will be compared and tracked against the original estimates, including processing and tracking of approved contract change orders.

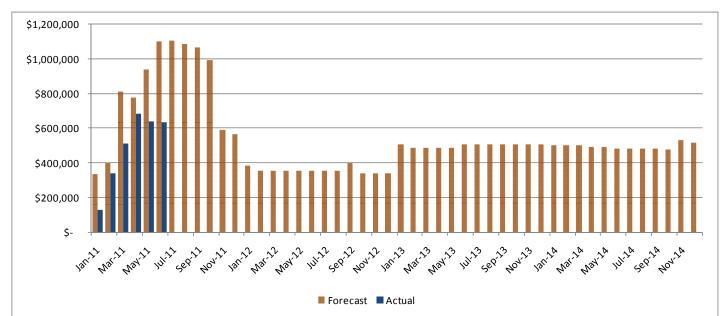
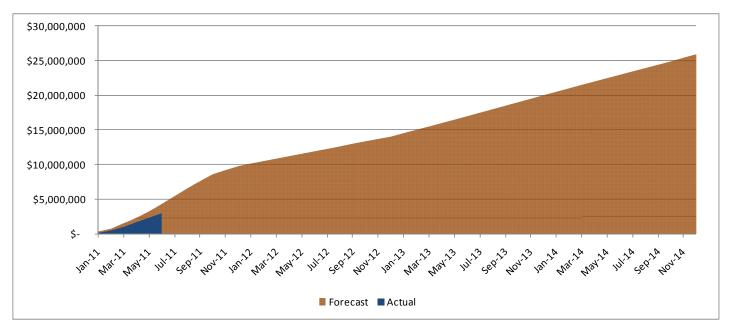


Figure 3. Actual vs. Forecast- PMA Costs





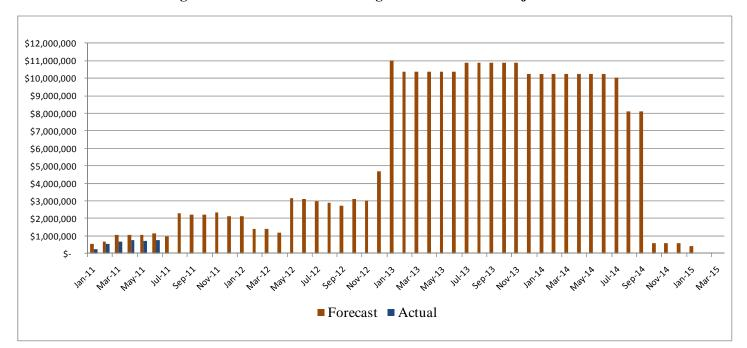


Figure 5. Actual vs. Forecast- Regional Desalination Project Costs

Notes: (1) The projected costs in Figure 5 and 6 do not include any costs associated with bond financing. Such costs will be paid directly from the forecasted bond proceeds. (2) Actual costs to date are based on the project expenses received at the time this report was produced. Any costs received later will be shown in next month's report, but will be reflected in the month the work was conducted in.

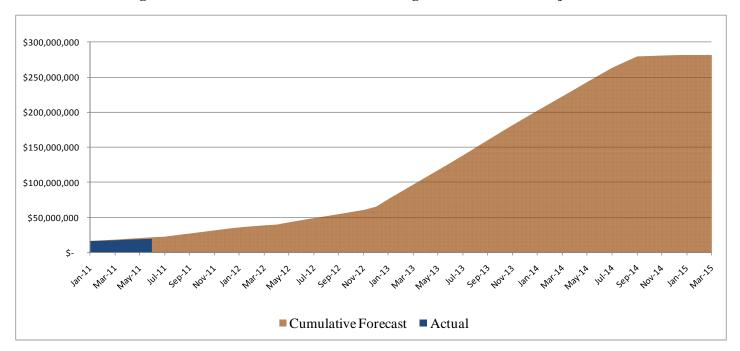


Figure 6. Cumulative Actual vs. Forecast- Regional Desalination Project Costs

Section 5 Project Status Updates

Some of the major project highlights for June 2011 are summarized below.

Task 1: Overall Project Management

- Weekly coordination with MCWD, CAW, and MCWRA in Marina Office
- Finalized the surveyor and geotechnical selection memo for PAC approval.
- Conducted interviews with top ranked Public Information Consultants and conducted a reference check.
- Conducted interviews with Coastal Commission Consultants.
- Consulted with PAC members on rescheduling the second CIF meeting.
- Responded to enquiries from community stakeholders regarding the CIF meeting.
- Updated alternate cash flow and schedule analyses to identify sequence of project activities pending funding outcome decision.
- Updated the project schedule and budget tracking documents based on progress made on project tasks and expenditure information provided by MCWD and MCWRA.
- Added additional information to the Regional Desalination Project website for updated public information. www.regionalwaterproject.org
- Provided additional requested schedule and program information to support development of the Financing Plan.

Task 2: Funding

- Continued efforts on developing the Clean Water SRF package for MCWD and MCWRA.
- Initiated development of letter to SWRCB responding to comments from EPA regarding project eligibility.
- Continued preparation of individual Title XVI Feasibility Studies for each application package.

Task 3: Environmental Coordination

- Completed revisions of Draft EA per comments from management team and provided Screencheck Draft Environmental Assessment (EA) to MCWD, MCWRA and CAW for review.
- Reviewed and commented on Screencheck Draft EA to ensure comments on draft were addressed.

- Received comments from MCWRA and MCWD legal staff and consolidated comments.
- Coordinated with CAW regarding their review of Environmental Assessment.
- Updated site plan and addendum to completed test well package for submission.
- DDA provided ongoing consultation for Section 2081 of the California Endangered Species Act.
- Communication with USBR and SWRCB regarding meeting to discuss coordination of NEPA and CEQA review; meeting was postponed from June 21 because USBR staff were not available.

Task 4: Permitting

- Submitted response to Coastal Commission on Notice of Incomplete (NOI) Application for the overall Coastal Development Permit (CDP) application.
- Met with PCA on June 15th to review brine details for NPDES permit.
- Prepared responses to comments from the CCC for the Slant and Vertical Test Well applications.
- Continued preparation for NPDES permit modification.
- Coordination with Trussell to finalize the Desalination Facility treatment process for the CDPH Permit.
- Continued coordination on obtaining other permits, including coordination with the State Lands Commission.

Task 5: System-Wide Engineering

- Reviewed Right of Way (ROW) draft appraisals for TAMC.
- Prepared Draft VE and Constructability RFPs for PAC review.
- Coordinated with Flow Science on surge recommendations for product water pipeline.
- Prepared finalized Geotechnical and Survey Contract for PAC review.

Task 6: Brackish Source Water Wells

- During this time period no activities occurred on this task.
- The work invoiced this period are activities that occurred earlier in the year (February 2011) prior to request from MCWRA for cessation of work.

Task 7/8: Brackish Source Water Pipeline

• During this time period no activities occurred on this task.

Task 9: Desalination Plant

- Conducted the 2nd Desalination Preliminary Design workshop on June 21st with MCWD and CAL-AM. Discussed the process design criteria and post-treatment options.
- Began developing the Desalination Plant Cost Estimate based upon preliminary 30% design drawings.
- Continued to develop the Desalination Plant Basis of Design report.
- Continued to refine preliminary design criteria, with a focus on architectural materials of construction and features, P&IDs, system hydraulics, brine pipeline to MRWPCA, landscaping concepts, stormwater conveyance and infiltration, post-conditioning design criteria, and electrical and structural design criteria.
- Continued development of electrical power requirements, electrical power sources and distribution to process areas at the site
- Continued coordination with Trussell, TJC, Burks Toma, and RMC design teams on schedule and design criteria
- Continued coordination with equipment vendors

Task 10: MCWD Product Water Pipeline

- Reviewed and summarized TAMC Phase II Environmental Site Assessment report for the Product Water Pipeline Preliminary Design Report
- Began evaluation of Pipe Materials for the Product Water Pipeline
- Continued development of the Product Water Pipeline Preliminary Design Report
- Reviewed draft TAMC appraisal report for consistency with Product Water Pipeline alignment

Task 11: CAW Coordination

• During this time period no activities occurred on this task.

Task 12: MCWD Tie-in Pipeline

• Coordinated with MCWD staff to discuss the MCWD Tie-In Location.

Task 13: Construction Management

• During this time period no activities occurred on this task.

List of Acronyms and Abbreviations

	Meaning
AFY	acre-feet per year
APE	Area of potential effect
Army	U.S. Army
ASR	Aquifer storage and recovery
BA	Biological Assessment
ВО	Biological Opinion
CAW	California-American Water Company
CDFG	California Department of Fish & Game
CDP	Coastal Development Permit
CDPH	California Department of Public Health
CEQA	California Environmental Quality Act
CIF	Community Involvement Forum
CPCN	Certificate of Public Convenience and Necessity
CPUC	California Public Utilities Commission
CSIP	Castroville Seawater Intrusion Project
CWA	Clean Water Act
D/B	Design/Build
DDA	Denise Duffy & Associates, Inc.
DRA	Division of Ratepayer Advocates
DWSAP	Drinking Water Source Assessment and Protection
EA	Environmental Assessment
EIR	Environmental Impact Report (CEQA)
EIS	Environmental Impact Statement (NEPA)
EPA	Environmental Protection Agency
I	Fort Ord Reuse Authority
ft	foot
GHG	greenhouse gas
gpm	gallons per minute
hp	horsepower
Hr	hour(s)
I&C	Instrumentation and Controls
in	inch
kw	kilowatt
kwh	kilowatt-hour(s)
lb	pound(s)
LCP	Local Coastal Program
LF	linear feet
MBUAPCD	Monterey Bay Unified Air Pollution Control District
MCWD	Marina Coast Water District
MCWRA	Monterey County Water Resources Agency
MG	million gallons
mg/l	milligrams per liter

Term	Meaning									
mgd	million gallons per day									
MPRPD	Monterey Peninsula Regional Park District									
MPWMD	Monterey Peninsula Water Management District									
MRWMD	Monterey Regional Waste Management District									
MRWPCA	Monterey Regional Water Pollution Control Agency									
NDPES permit	National Pollution Discharge Elimination System permit									
NEPA	National Environmental Policy Act									
NHPA	National Historic Preservation Act									
PAB	Private Activity Bonds									
PAC	Project Advisory Committee									
PCAs	Potentially Contaminating Activities									
PG&E	Pacific Gas and Electric									
PMA	Project Management Agreement									
ppm	parts per million									
psi	pounds per square inch									
RDP	Regional Desalination Project									
Reclamation	Bureau of Reclamation, U.S. Department of Interior									
REF	Renewable Energy Facility									
RFP	Requests for Proposals									
RFQ	Requests for Statements of Qualifications									
RMC	RMC Water and Environment, Project Manager									
RO	Reverse Osmosis									
ROW	Right-of-Way									
RUWAP	Regional Urban Water Augmentation Project									
SCADA	Supervisory Control and Data Acquisition									
sf	Square Feet									
SOQ	Statements of Qualifications									
SRF	State Revolving Fund, California									
SVRP	Salinas Valley Reclamation Plant									
SWRCB	State Water Resources Control Board									
TAC	Technical Advisory Committee									
TAMC	Transportation Agency for Monterey County									
TJC	TJC and Associates, Inc.; Electrical/I&C subconsultant to RMC									
USBR	United States Bureau of Reclamation									
USFWS	United States Fish & Wildlife Service									
WPA	Water Purchase Agreement									
***************************************	<u> </u>									

Appendix A

Invoice Detail Cost Breakdown: June 2011

	In	voice Total		MCWI	O Costs		MCWR	A Costs		CAV	/ Costs
Task 1 Program Management		90,140.13	\$	59,186.26	66%		23,733.57			7,220.30	8%
Project Administration		42,960.50	\$		% of task 2-12			% of task 2-12	_		% of task 2-12
Public Support		7,905.18	\$	2,635.06	33%		2,635.06		_		33%
Budget and Schedule Management	\$	17,452.44	\$	7,853.60	45%		7,853.60	45%	\$		10%
Quality, Safety and Risk Management	\$	480.00	\$	216.00	45%		216.00	45%			10%
Financial Analysis	\$	2,477.01	\$	1,114.65	45%		1,114.65	45%	\$		10%
Contract Procurement and Admin		18,865.00	\$	8,960.88	48%		8,960.88	48%	\$		5%
Litigation Support		-	\$	-	33%		-		\$		33%
Task 2 Funding		14,003.75		<u>.</u>	80%		2,711.60				1%
Clean Water SRF Program		12,893.75	\$	10,377.90	80%		2,515.85	20%			0%
Bond Funding		585.00	\$	468.00	80%		117.00	20%			0%
Title XVI Funding	\$	525.00	\$	309.75	59%		78.75	15%			26%
Federal Appropriations			\$	-	59%		-	15%			26%
Other funding opportunities				-	59%		-	15%			26%
Task 3 Environmental Coordination	_	20,084.41	\$	7,790.17	39%		7,287.48	36%	_	5,006.76	25%
NEPA coordination		12,066.50	\$	4,022.17	33%		4,022.17	33%	\$,	33%
Enviro Mitigation Delineation		1,142.49	\$	674.07	59%		171.37	15%			26%
Local CEQA Adoption Environ Compl Mon During Const	\$	6,875.42	\$ \$	3,093.94	45% 80%		3,093.94	45% 20%	\$		10% 0%
·	*	04.057.04		05 000 44							
Task 4 Permitting		64,357.04	\$	35,039.44	54%		18,872.40	29%		10,445.20	16%
Test Well Permitting Coastal Commission	\$	6,773.50	\$ \$	10,445.20	0% 33%		6,773.50 10,445.20	100%	\$	10,445.20	0% 33%
Coastal Commission CDPH		31,335.60				_			_		0%
RWQCB	\$	1,700.00 17,956.69	\$ \$	1,364.55 17,956.69	80% 100%	_	335.45	20%	\$		0%
County	\$	175.00	\$	140.00	80%	_	35.00	20%	_		0%
Local	Ψ	173.00	\$	140.00	80%	_	33.00	20%	_		0%
Misc.	\$	6,416.25	\$	5,133.00	80%	_	1,283.25	20%	_		0%
Task 5 System-wide Engineering	\$	13,277.46	\$	7,853.07		\$	856.52		\$	4,567.87	
Project-Wide Engineering		765.00	\$	452.65	59%		111.18	15%	_		26%
System-Wide Control Systems/SCADA	\$	8,733.38	\$	4,366.69		\$	-		\$		
MCWD	\$	4,366.69	\$	4,366.69	100%	\$	-	0%	\$		0%
MCWRA	-		\$	-	0%		-				0%
CAW	\$	4,366.69	\$	-	0%	\$	-	0%	\$	4,366.69	100%
Surveying and Mapping	\$	1,287.83	\$	1,033.83	80%	\$	254.00	20%	\$	-	
ROW and Easement	\$	2,041.25	\$	1,638.65	80%	\$	402.60	20%			
Preliminary Geotechnical Services	\$	450.00	\$	361.25	80%	\$	88.75	20%			
Value Engineering coordination			\$	-	80%		-	20%			
Constructability Review Coordination			\$	-	80%		-	20%			
Acceptance Test Planning			\$	-	80%	\$	-	20%	\$	-	
Task 6 Brackish Wells	\$	7,642.01	\$	-	0%	\$	7,642.01	100%	\$	-	0%
Task 7 & 8 Brackish Water Pipeline			\$	-	0%	\$	-	100%	\$	-	0%
Task 9 Desalination Plant	\$	422,093.88	\$	422,093.88	100%	\$	-	0%	\$	-	0%
Task 10 Product Water Pipeline	\$	4,038.75	\$	4,038.75	100%	\$	-	0%	\$	-	0%
Task 11 CAW Coordination		-	\$		0%		-	0%			100%
Task 12 MCWD Tie-in Pipeline		510.00	\$		100%		-				0%
Task 13 Construction Management			\$	-	80%			20%			070
	_	626 147 42	÷	E 47 667 00	7		61 102 50	7	_		407
Total	Þ	636,147.43	Þ	547,667.22	86%	\$	61,103.59	10%	\$	27,376.62	4%

Appendix B

Monterey Bay Regional Desalination Project Permiting Matrix

								Reg	ional Desal	lination Project					
Agency or Department	Permit or Approval	Contact Information	CAW- Te	Brac Sou est Wa	rce Source er Wate	e r Desal		Product Water Pipeline	MCWD Tie-in Pipeline	Transmission Pipeline	Monterey Pipeline	Seaside Pipeline		ASR Pipeline and Wells	Status / Notes (Date Updated: 07-29-11)
FEDERAL AGENCIES U.S. Environmental Protection Agency	Class V Underground Injection Control Program (Part C	·,												v	
(USEPA) U.S. Fish and Wildlife Service (USFWS)	Safe Drinking Water Act) Endangered Species Act compliance (ESA Section 7		✓											Х	Not required
	consultation) Fish and Wildlife Coordination Act (16 U.S.C. 661-667e the Act of March 10, 1934; ch. 55; 48 stat. 401)														Not required
National Oceanic & Atmospheric Administration (NOAA) – Fisheries	or Endangered Species Act compliance (ESA Section 7 consultation or ESA Section 10 approvals)	Jacqueline Pearson Meyer 777 Sonoma Ave, Room 325, Santa Rosa, CA 93941													
Monterey Bay National Marine Sanctuary	Review and coordination for all RWQCB 404, Section 1 and NPDES permits			x	х	х	х	х	х	х	х	х	х	х	Consultation only; permitting through other state and federal agencies. Started coordination; conducted meeting.
	Authorization Permit			X.	,										Submitted draft authoriziation permit application to MBNMS on 5/23/11.
Presidio of Monterey	Coordination for Rights of Entry	Darcy Brewer, U.S. Army Presidio of Monterey 1759 Lewis Road, Suite 210, Monterey, CA 93944	_								х			х	
Fort Ord Reuse Authority / Army (FORA)	Coordination with FORA for Right of Entry (FOST/FOSL		,									х	х	х	No FORA right of entry required for MCWI facilities; only required for Seaside Pipeline Terminal Reservoir and ASR wells and Pipeline
U.S. Army Corps of Engineers (ACOE)	Nationwide Section 404 Permit (CWA, 33 USC 1341) Section 10, Rivers and Harbors Act Permit (33 USC 403)														No impacts to Waters of the U.S. No impacts to Waters of the U.S.
Federal Aviation Administration	Form SF 7460-1, Notice of Proposed Construction and Alteration for Airport Airspace Aeronautical Study														Permit only required if structures > 73 feet tall
STATE AGENCIES															
California Public Utilities Commission	Certificate of Public Convenience and Necessity (PUC Article 1)	Andrew Barnsdale 505 Van Ness Ave. San Francisco, CA 94102	✓ .							х	х	х	х	х	Completed
State Water Resources Control Board, Centra Coast Regional Water Quality Control Board	General Construction Activity Storm Water Permit	Mike Higgins - mhiggins@waterboards.ca.gov, 805-542- 4649		x x	х	х	х	х	х	х	х	х	х	х	Use State General Permit for construction; started coordination
	401 Water Quality Certification (CWA Section 401)														Not required; no 404 Permit required
	Waste Discharge Requirements. (Water Code 13000 et seq.)]]	x x	x	x	х	x	х	х	x	X		х	Use low-threat General Permit for test well and pipeline testing; started coordination.
	National Pollutant Discharge Elimination System (NPDES) Permit (CWA Section 402)					х	х								Started coordination. Met with RWQCB an MRWPCA to discuss NPDES requirement
	Facility Operations Stormwater Permit					X?									Use State General Permit for industrial site
California State Lands Commission	Rights-of-Way (Land Use Lease) (California Public Resource Code Section 1900); Lease amendment	Jane Smith - jane.smith@slc.ca.gov, 916 574-1892 100 Howe Ave. Ste 100-South						X?							Coordinating with SLC for jurisidication determination. Meeting with Jane Smith or 6/6/11
California Coastal Commission	Coastal Development Permit (Public Resources Code 30000 et seq.)			x x	x	x	x	x	х	x	x	x			Submitted Coastal Development Permit for the Monterey Bay Regional Desalination Project on April 1, 2011. Acquired all letter of concurrence from Local Coastal Programs. Submitted response to CCC Notice of Incomplete for RDP on 5/31. Submitted CDP for the Test Well Program on April 14, 2011.
California Department of Fish and Game (CDFG)	Streambed Alteration Agreement (California Fish and Game Code Section 1602)										¥				Alignment requiring permit has been delete
	California Endangered Species Act Section 2081 Incidental Take Permits (CESA Title 14, Section 783.2)	7329 Silverado Trail, Napa, CA 94558	1										x		
	California Endangered Species Act Section 2081 Incidental Take Permits (CESA Title 14, Section 783.2) Letter of Concurrence re: no permit required			x x	х	x	х	х	х	х	х				No take required for any areas EXCEPT the Terminal Reservoir site.
	Permit to Operate a Public Water System (California Health and Safety Code Section 116525)	Jan Sweigart 1 Lower Ragsdale, Bdg 1, Ste 120, Monterey, 93940		x	х	x	x	x	x	x	х	х	x	x	
California Department of Transportation (Caltrans)	Encroachment Permit (Streets and Highway Code Section 660)	Steve Senet - 805-549-3206 Steve.senet@dot.ca.gov 50 Higuera St, San Luis Obispo 93401			х			х	x	х	x				Submitted information package to Steve Senet at Caltrans on 3/4/11. He has provided a new contact, Peter Hendrix, to begin coordinating with. A meeting will be up in Fall 2011.
	n Encroachment, easement, or property acquisition for an project component	kgray@parks.ca.gov 2211 Garden Road, Monterey 93940						х	х	x	х	х			Right of Entry permits and encroachment permits will be required. Info package submitted to Ken Gray 5/23/11.
California State Historic Preservation Office (SHPO)	Section 106 Consultation; National Historic Preservation Act (16 USC 470)			x x	х	х	х	х	х	Х	х	х	х	х	

1

Monterey Bay Regional Desalination Project Permiting Matrix

		Regional Desalination Project														
Agency or Department	Permit or Approval	Contact Information	CAW- only	Test Wells	Brackish Source Water Wells	Brackish Source Water Pipeline	Desal Plant		Product Water Pipeline	MCWD Tie-in Pipeline	Transmission Pipeline	Monterey Pipeline	Seaside Pipeline	Terminal Reservoir	ASR Pipeline and Wells	Status / Notes (Date Updated: 07-29-11)
LOCAL AGENCIES Monterey County Public Works Department	Encroachment Permit (Monterey County Code (MCC)	Laura Lawrence -														Submitted information package to John Fo
Monterey County Public Works Department	Title 14 Chapter 14.040)	Laurence - lawrencel@co.monterey.ca.us, 831-755- 5148 168 W. Alisal St, 2nd Floor Salinas, CA 93901			Х?	X?	x	X?	X?							on 3/17/11. Coordinating with Laura Lawrence to confirm permit requirements from all Monterey County departments.
Monterey County Health Department, Environmental Health Division	Well Construction Permit (MCC, Title 15 Chapter 15.08, Water Wells)			х	х										х	Started coordinating with Department for w
Environmental Health Division	Hazardous Materials Business Plan (Health and Safety Code Chapter 6.95)						x									requirements. Submitted general information package to Monterey County 3/17/11; John Ford provided Laura Lawrence as the new Cour contact.
	Hazardous Materials Inventory (Health and Safety Code Chapter 6.95)						Х									
	Permit to Construct & Operate Desalination Facility (MCC Chapter 10.72)						х									Submited draft application November 2009 Met with the County Health Department.
	Hazardous Material/Waste Permit						Х									
	Variation on Monterey County Noise Ordinance (MCC Chapter 10.72)															Need for this permit is currently uncertain
Monterey County Planning and Building Inspection Department	Use Permit (MCC Chapter 21.72 Title 21)															MCWRA/MCWD expempt from having to acquire Use and Building Permits from loca agencies.
	Grading Permit (M.C.C., Grading and Erosion Control Ordinance, Chapter 16.08 – 16.12)				х	х	х	х	х							
	Erosion Control Permit (MCC, Grading and Erosion				х	х	х	Х	х							
Monterey Peninsula Regional Park District	Control Ordinance, Chapter 16.08 – 16.12) Encroachment Permit; Right of Entry	Tim Jensen			^	^		^	^							
, ,		60 Garden Court, #325, Monterey 93940							х	х	х	х	х			
Monterey Regional Water Pollution Control Agency	Easement Participation agreements / Sewer Connection Permit						X	X								On-going coordination
Monterey Regional Waste Management Distri							X	X								On-going coordination
	Construction Easement					х	^									Required if pipeline is in Charlie Benson Lane.
Monterey Bay Unified Air Pollution Control District (MBUAPCD)	Authority To Construct. (Local district rules, per Health and Safety Code 42300 et seq.)	Jean Getchell - 831-647-9411 x227 jgetchell@mbuapcd.org 24580 Silver Cloud Ct, Monterey, 93940			Х?	X?	X?	X?	X?	X?	X?	X?		X?	X?	Confirm that permit is not required; get lett of concurrence
	Permit To Operate. (Local district rules)						X?									Confirm that permit is not required; get lett of concurrence
Transportation Agency of Monterey County	Easement	Debra Hale 55-B Plaza Circle, Salinas 93901							х	х	x	X?	X?			
City of Marina	Grading Permits	55-B Plaza Circle, Salinas 9390 i			х											Started coordination with the City of Marina
	Encroachment Permit				X	X			Х	X?						
	Use Permits								^	Λ:						MCWRA/MCWD expempt from having to
City of Sand City	Building and Grading Permits															acquire Use and Building Permits from loca agencies. MCWRA/MCWD expempt from having to
	Encroachment Permit															acquire Use and Building Permits from local agencies.
City of Seaside	Building and Grading Permits		✓								Х					ASR wells on federal lands; permit from
,			✓									X	х	Х	Х	Seaside not required.
	Encroachment Permit									X?		Х	Х	Х	х	ASR wells on federal lands; permit from Seaside not required.
	Use Permit		1											х	х	ASR wells on federal lands; permit from Seaside not required.
City of Monterey	Building and Grading Permits															
City of Pacific Grove	Encroachment Permit Building and Grading Permits		✓									Х				
City of Pacific Grove	Building and Grading Permits Encroachment Permit											X				
Seaside Groundwater Basin Watermaster	Permit for injection/extraction		· /									^			х	
Monterey Peninsula Water Management	Water System Expansion Permit (MPWMD Board of		i i								х	х	х	х	X	
District (MPWMD) Underground Services Alert (USA)	Directors Ordinance 96) Utility clearance before subsurface work		√		Х	х	Х	Х	Х	х	X	X	X	X	X	Call 2 days before you dig.
CAW and Local Water Agencies	Participation/purchase agreements				X	X	X	X	X	X	X	X	X	X	X	days solers you dig.
PRIVATE ENTITIES											,	,		,		
CEMEX	Land use agreement			Х	Х											
Armstrong Family Landowners	Land use agreement Land lease/sale; Easements and encroachment			Х	Х	Х	Х									
					х	х	Х	х	Х	х	X	X	X	X	х	

- Notes:

 1. Permits for brine discharge pipeline are for the construction and operation of a pipeline required to connect the desal plant with the SVWRP outfall. Revised permitting for new outfall discharges are not included.
- 2. The cogen plant is a separate project. Power will be purchased from them and therefore no permitting is required for this aspect of the project.

 3. X? means we believe we need a permit but we don't yet know because design is not complete. During final design the X? will either go away or become X.